Envision 2035 Task Force

Participate. Bring Your Ideas. Imagine the Possibilities.

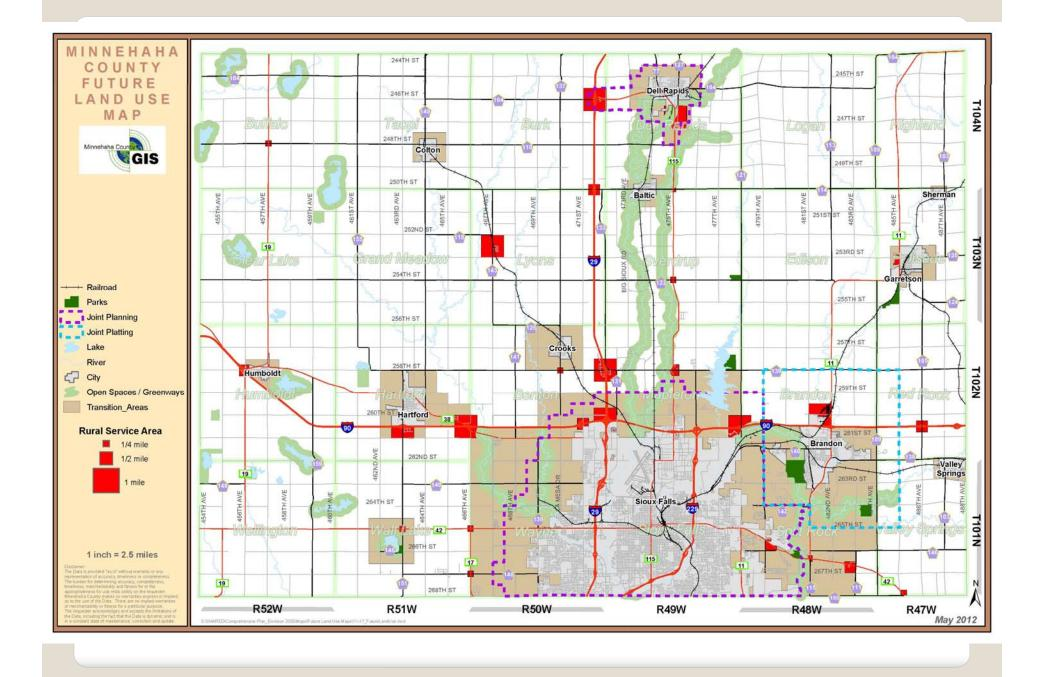
Minnehaha County Planning & Zoning

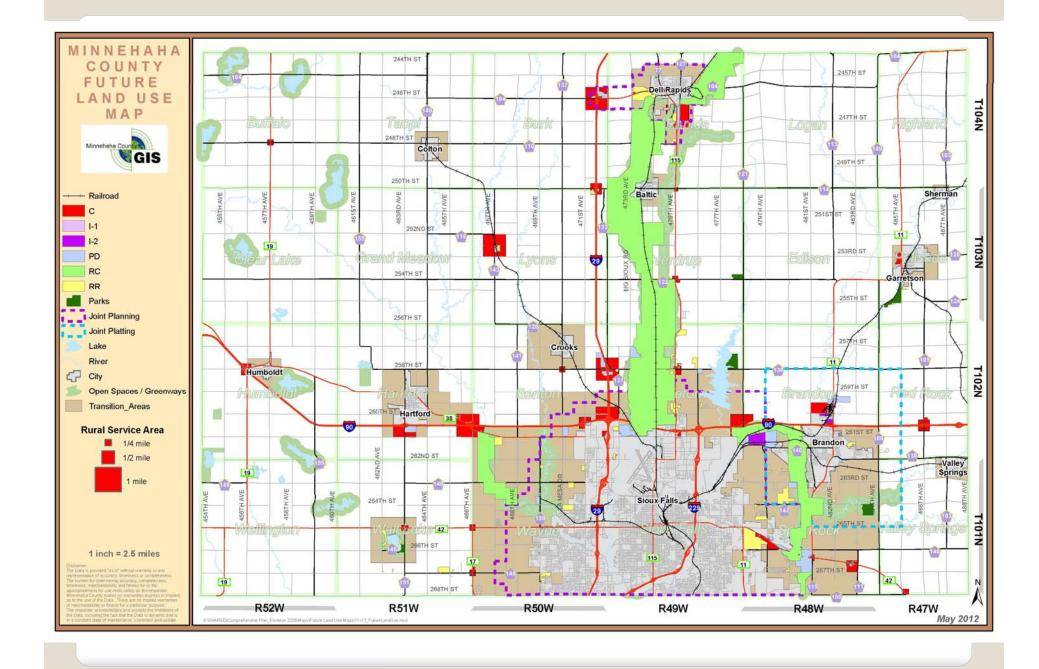
Ryan Streff

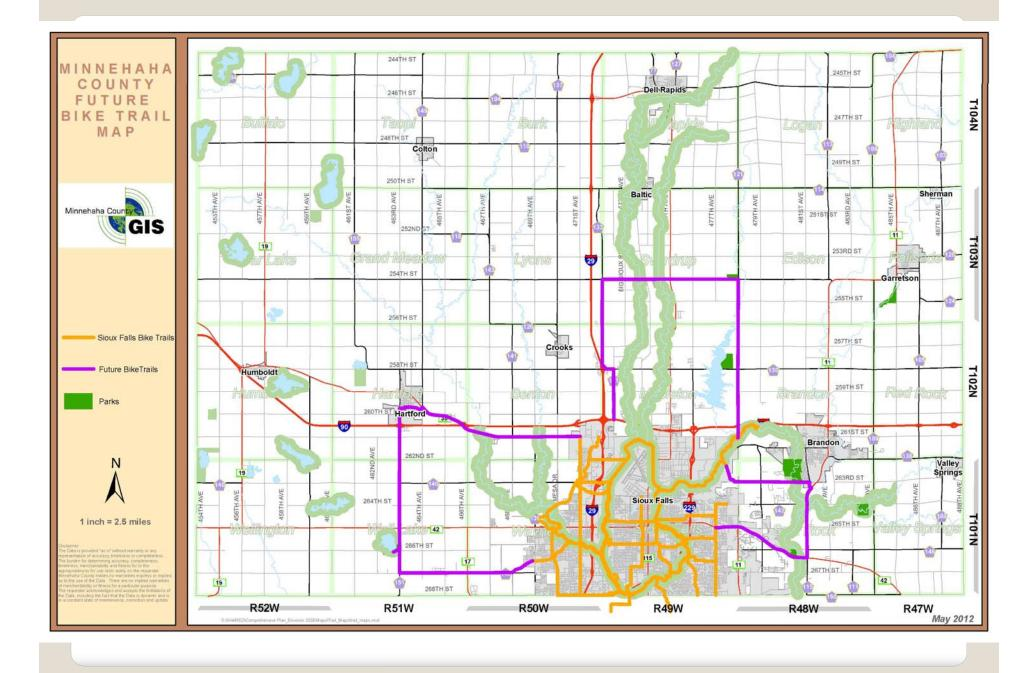
Agenda - May 31, 2012

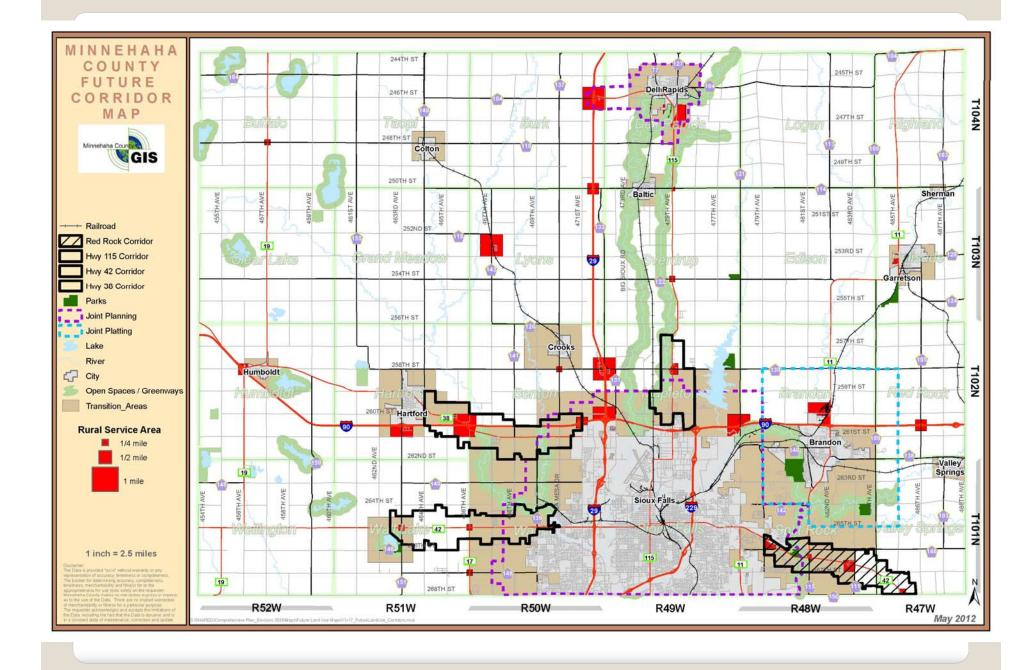
- 1) Updated Land Use Maps
 - 1) Group Activity & Comment
- 2) Future Trail/Park Maps
 - 1) Group Activity & Comment
 - 1) Wall Lake
 - 2) Bucher Prairie
 - 3) Others?
- 3) Corridor Plans
 - 1) Group Activity & Comment
 - 1) HWY 38 (Sioux Falls to Hartford)
 - 2) HWY 42 (West of Sioux Falls)
 - 3) Others?
- 4) Building Eligibility Clustering
- 5) Public Comments
- 6) Next Meeting Details
 - 1) June 28, 2012



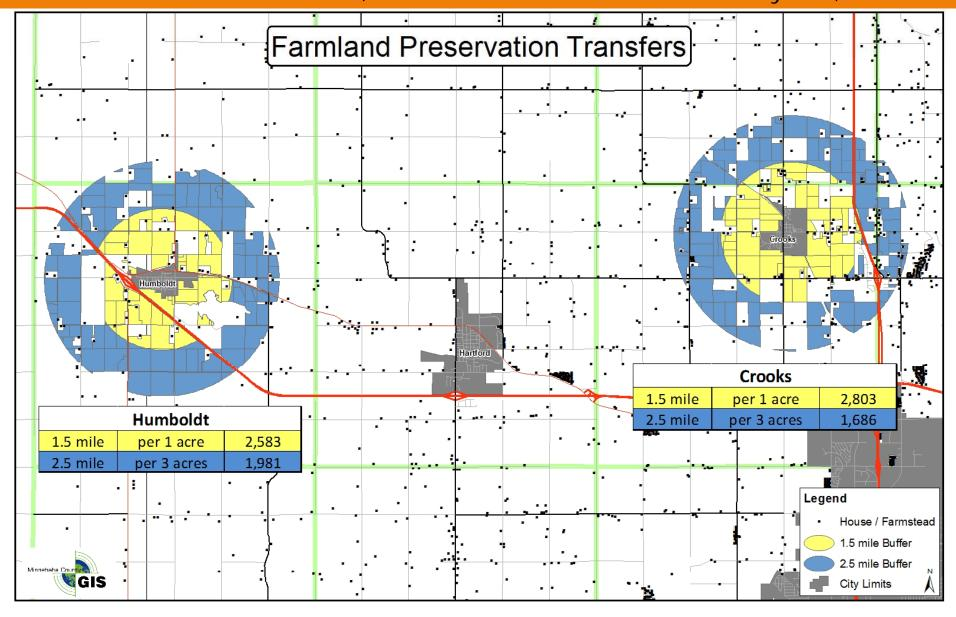


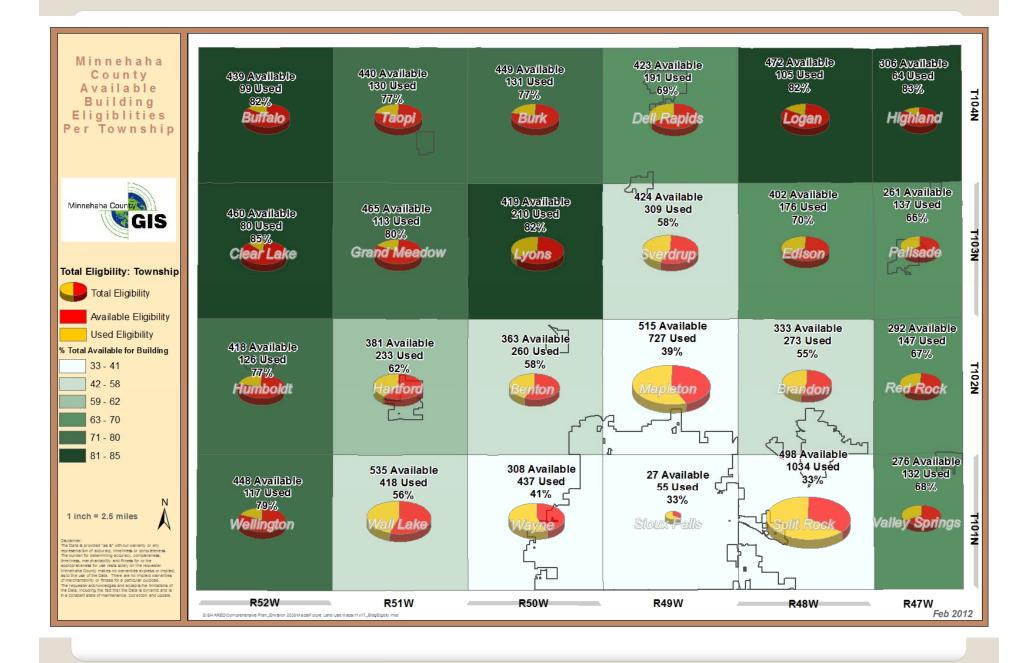






Within Humboldt & Crooks = 9,053 BE / Within Minnehaha County = 9,354 BE





Other Questions or Comments?

envision2035.minnehahacounty.org

Next Meeting?

June 28, 2012