# Envision 2035 Task Force

Participate. Bring Your Ideas. Imagine the Possibilities.

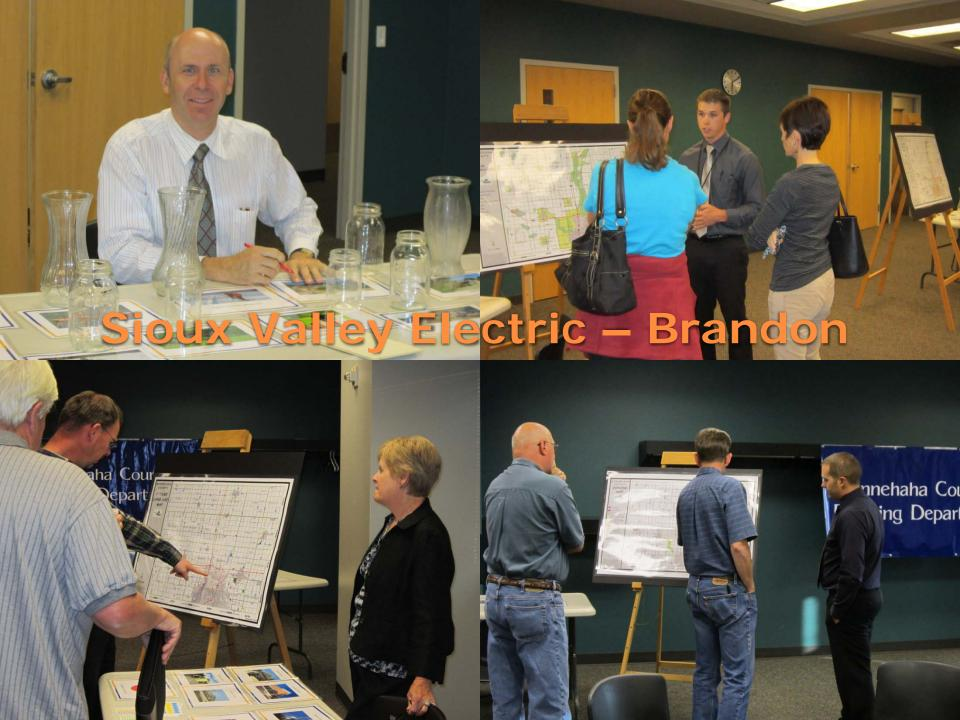
Minnehaha County Planning & Zoning

Ryan Streff

# Agenda – November 1, 2012

- 1) Review of Community Open Houses
  - 1) Brandon
  - 2) Hartford
  - 3) Dell Rapids
  - 4) Tri Valley
  - 5) FYI -Attendance
    - Average 25 that signed in
- 2) Public Comments
- 3) Next Meeting Details
- 4) 2013 Calendar











## Land Use - Community Open House



Red – Commercial

Blue – Industrial

Yellow – Residential













Residen- Yellow Dot



Commercial = RED DOT



## Land Use - Community Open House



Red – Commercial

Blue – Industrial

Yellow – Residential



#### Transportation - Community Open House

MINNEHAHA

Green – Need Stop Signs

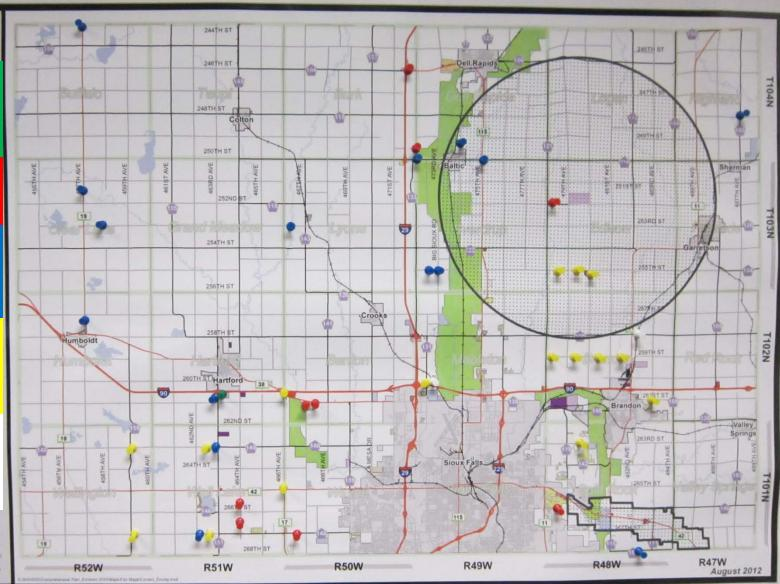
Red – Speeding


Blue – Poor RD Conditions

Yellow – Hard Surfacing

White – RR Signals Needed

Comments
The Color Symposium of the 10° although supremy of they
the Color Symposium of the 10° although supremy of they
the bredder for patientizing parties or conventional
than the color of the color of the color of the
theory of the color of the color to it the
theory of the color of the color to the color
to the color of the color. However, the color
to the color of the color. However, the color
to the color of the color. However, the color
to the color of the color of the color
than the color of the color of the color
than the color of the color of the color
than the color
th





**SPEEDING** 



**RAILROAD SIGNALS** 






**POOR ROAD CONDITIONS** 



**NEED STOP SIGN** 





#### HARD SURFACING



#### Transportation - Community Open House

MINNEHAHA

Green – Need Stop Signs


Red – Speeding

Blue – Poor RD Conditions

Yellow – Hard Surfacing

White – RR Signals Needed

Constitution of the last of the last particular and appropriate field of the last particular and appropriate field of the last particular and appropriate field to the last particular and appropriate field production of the last particular and appropriate field to the last field to the last particular and appropriate field to the last field to the last particular and the last field to the last particular and the last field to the last field to the last particular and the last field to the last field to the last particular and the last field to the last particular and the last particula



Parks/Open Space

	Playground	Bike Trails	Picnic Shelters	Walking Trails	Parks	Snowmobiling	Kajak/Canoe	Hunt/Fishing	Camping	Cross Country	Ball Fields
TRI VALLEY	1	12	3	7	2	1	3	2	3	0	0
HARTFORD	9	37	22	13	25	12	30	12	12	8	3
DELL RAPIDS	0	2	1	0	7	0	0	0	0	1	0
BRANDON	5	14	15	8	4	2	5	2	2	8	0
TOTAL	15	65	41	28	38	15	38	16	17	17	3



### **AG Activity**

TOTAL					
	Strongly				Strongly
	Agree	Agree	Neutral	Disagree	Disagree
Preservation	26	10	1	0	0
	1/10 Acres	1/80 Acres	1/1Acre	No change	
Dwelling per acre	6	2	0	29	0
	no limit	1/8 mile	1/4 mile	1/2 mile	1 mile
CAFO setback	6	0	4	14	15
	Strongly				Strongly
	Agree	Agree	Neutral	Disagree	Disagree
Corporate Farms	6	8	8	10	6
	Strongly				Strongly
	Agree	Agree	Neutral	Disagree	Disagree
bunk-houses	5	16	8	3	6
	Strongly				Strongly
	Agree	Agree	Neutral	Disagree	Disagree
run-off	11	15	5	7	3
	Farmer	Hobby	Acerage	Subdivision	
personal description	13	8	13	5	

#### AGRICULTURAL SURVEY

Agriculture is an important part of Minnehaha County's economic health and regulations supporting the preservation of agriculture should be required in this plan.

Strongly Agree Agree Neutral Disagree Strongly Disagree

Current regulations allow one single family dwelling per quarter-quarter (40 acres). I think this regulation should allow:

1 house per 10 acres 1 house per 80 Acres 1 house per acre No change

People who want to build a house in the county should not be allowed to build within \_\_\_\_ of an existing Concentrated Animal Feeding Operation (Feedlot).

As close as they want 1/8 mile 1/4 mile 1/2 mile 1 mile

Large corporate farming operations should be allowed in Minnehaha County.

Strongly Agree Agree Neutral Disagree Strongly Disagree

Some agricultural operations, such as a dairy, need employees on site 24/7. I think that these operations should be allowed to construct bunkhouses or other types of living quarters on their property.

Strongly Agree Agree Neutral Disagree Strongly Disagree

Run-off from farm fields and other agricultural uses cause environmental problems.

Strongly Agree Agree Neutral Disagree Strongly Disagree

The following best describes me:

Farmer Hobby Farmer Rural Acreage Resident Subdivision Resident

	BRANDON
1	Please supply information door to door or in Shopping News about wind energy for homeowners - such as permits
2	Allow poultry in subdivisions
3	Allow more pets per home in subdivisions than are allowed in Sioux Falls
4	Pave roads in subdivisions
5	Drain tile is a HUGE issue affecting downstream properties. This needs to be addressed. The amount of tile installed over the last
	few years has dramatically increased. Flooding downstream is a result along with a dramatic affect on wildlife habitat.
1	There has been a visible decrease in wildlife because of tiling "farmable/seasonal wetlands" and removal of large shelter belts. With the dry year, areas that have very seldom been farmed have now been tile affecting downstream drainage and wildlife.
7	Need more environmental protection
8	Water quality needs to be checked
9	Saddle back
10	Trail Access
11	Sweep old Brandon RD #140
12	Build some roads through the hills southeast of Rice St. between Cleavand Ave. and Six Mile Road. This area is a barrier to economic
	activity due to no traffic corridors. Also prevents ease of access for emergency response vehicles
13	Reconstruct SD HWY 42 east of Sioux Falls
14	RR crossing on 70th Street in Swanson Tracts is in need of repair
15	70th Street needs to be paved
16	Move traffic away from 26th St (between Hwy 42 & Hwy 11) residential area with too much heavy traffic now.
17	Would like hard surfacing at West Chestnut Blvd to Redwood Blvd and Redwood Blvd to North Chestnut Blvd
18	Pave Maple St. from 6- Mile Rd east to Brandon (Sioux River Bridge)

	HARTFORD
1	We got a post card invitation. Some got a post card invitation and a 3 page letter of invitation.
2	Will Ellis Road area be another major route around west Sioux Falls off I-90 exit?
3	Regrade and blacktop Madison street to Ellis Road.
4	Support commercial/industrial development along railroads. Do not place residential growth along the railroads.
5	Environmental protection is critical. For example, water quality, landscaping buffers, farm/livestock run off should be monitored.
6	Very poor construction an reworking of Highway 38. Speed limits, passing lane markings. Extremely poor resurfacing job.
7	Bridge conditions on 253rd Street, 1/2 mile east of Highway 19
8	Sign of notify Highway 122 at the intersection of Hwy 133 & Hwy 122
9	Road condition 268th Street from Big Sioux River to the Casino was damaged by the Lewis & Clark project and is in bad shape in
	spots
10	Road condition Highway 100 west and east side of Sioux falls
11	Need lighted intersection at Hwy 42 and Hwy 19- very dark and dangerous at night
12	Humboldt needs a grocery store
13	As highways are upgraded, add bike lanes. Consider bike paths in northwest part of the county
14	Have a canoe launch on the east side of the Big Sioux River across from the F.O.P. and west of Iverson's crossing on Hwy 42. Have
	public access on both sides of the river.
15	The more development for businesses or places of people to live - leaves less land to grow food for people and livestock. This should
	be considered.

	DELL RAPIDS
1	Thanks for your time. Great discussion.
2	Cities/Municipalities need adequate treatment systems
3	Industrial use at I-29 Dells exist is needed. Land is already zoned for light industrial.
4	More commercial uses in Dell Rapids - grocery and businesses
5	Commercial use on the north side of Sioux Falls - grocery and drug store
6	Highway 154 - speeding over I-29 bridge at Dells exit. Poor visibility over bridge
7	255th Street from 478th Ave to 480th Ave needs to be hard surfaced to Nordstrom's
8	272nd Avenue - speeding but there is minimal enforcement. Posting signs could help. Bridge closure has made it worse.
9	Bridges on EROS road - all county roads in general
10	Dust control needed by Nordstrom's due to all the truck traffic. Pave the access. Township should not bare the costs of this part of
	the road

	TRI-VALLEY
1	Jake breaking from trucks at feedlot located at 459th/249th Avenue
2	Scott Again. Terminal dust control on road? Have not seen water down attemps yet with traffic. Looks like gravel base to me and
	not aggregate as was said.
3	Thanks for taking time to ask for ideas and opinions.
4	Stop sign at 257th & 465th leaning to the left.
5	RR Crossing on HWY 130, 1/10 mile east of Hwy 11, is very rough
6	running 57th street east to the casino would be very helpful
7	keep county as it is, no more people
8	hold a meeting for all rural county bike riders to focus on developing trails
9	there is enough land owned by the government; support private industry and ag
10	No building structures in a wetland unless a land mitigation is purchased (example 2 to 1 ratio). Wetland determination should be
	needed before building any type of structure. Just as it is needed for drainage.



#### Fair Booth

Approximately 150 Surveys

Many questions about development, Setbacks, Ag Preservation, Green Space/Parks/Trails, roads

General Questions about Comp Plan and the Process

Questions about Sioux Fall that their Comp Plan

#### Envision 2035 Raffle Questions Please Circle Your Answer!

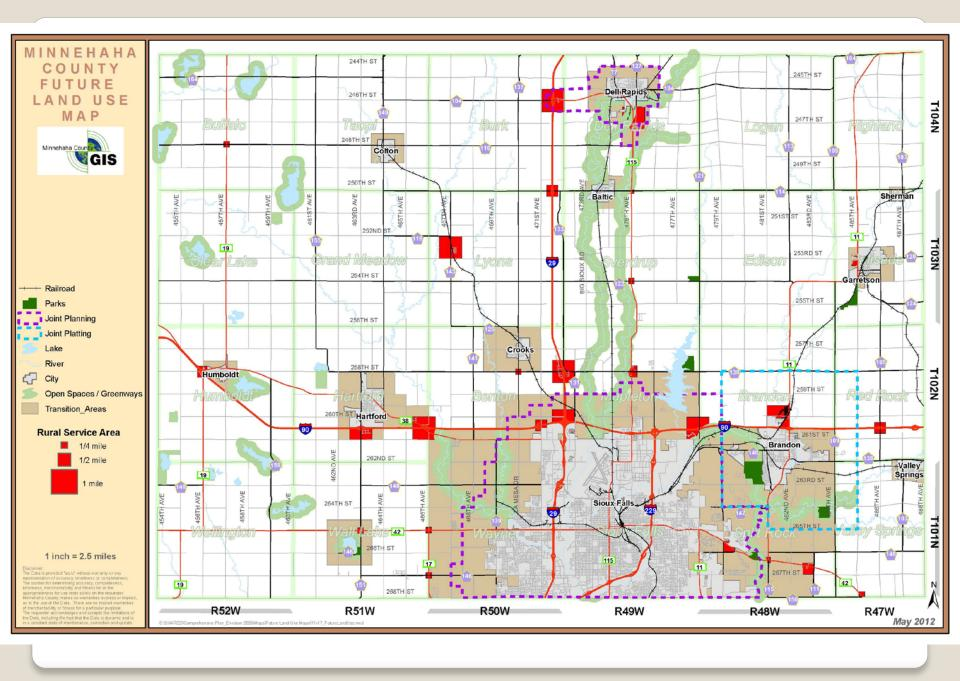
1)	Where do you live?	8	C	97 17
	Rural Minnehaha	Small Town, l	MC Sioux	Falls Other
2)	What do you believe there			
	48 Residential	49 Commercial	21 Indu	
	Residential	Commercial	mdu	striar Agriculture
3)	Are bike and walking trail			
	87 Yes	24 No	22 Maybe	13 I Don't Know
	165	140	Maybe	1 Doll 1 Kilow
4)	Would you use bike or wall		20	F
	108 Yes	16 No	20	5 I Don't Know
	Tes	No	Maybe	1 Don't Know
5)	Should there be more restr			
	30	69	22	23
	Yes	No	Maybe	I Don't Know
6)	Have you visited the Coun 102	ty Parks? 11		
	Wall Lake	Bucher Prairie	e	
7)	What is your opinion of the	e County Parks	?	
	56 Great	48 Fair	8 Needs Work	1 Not Good
	Gleat	гаш	Needs Work	Not Good
8)	Are you satisfied with the v			is being developed, such as
	where commercial is locate	e <mark>d, limiting how</mark> 16	sing, etc. 30	22
	Yes	No	Maybe	I Don't Know
	103	110	Mayoc	1 Don't lalow
9)	Does the County require B	uilding Permits 5	<b>?</b> 5	34
	Yes	No		I Don't Know
	Tes	No	Maybe	I Don't Know
omn	1ents:			
Voulé	l you like to receive emails r	egarding the de	velopment of t	he Envision 2035 Plan? V/
· ouit	•	canding the de	· cropment or t	ne Envision 2000 I tall. 17.
	<ul> <li>Email Address</li> </ul>			

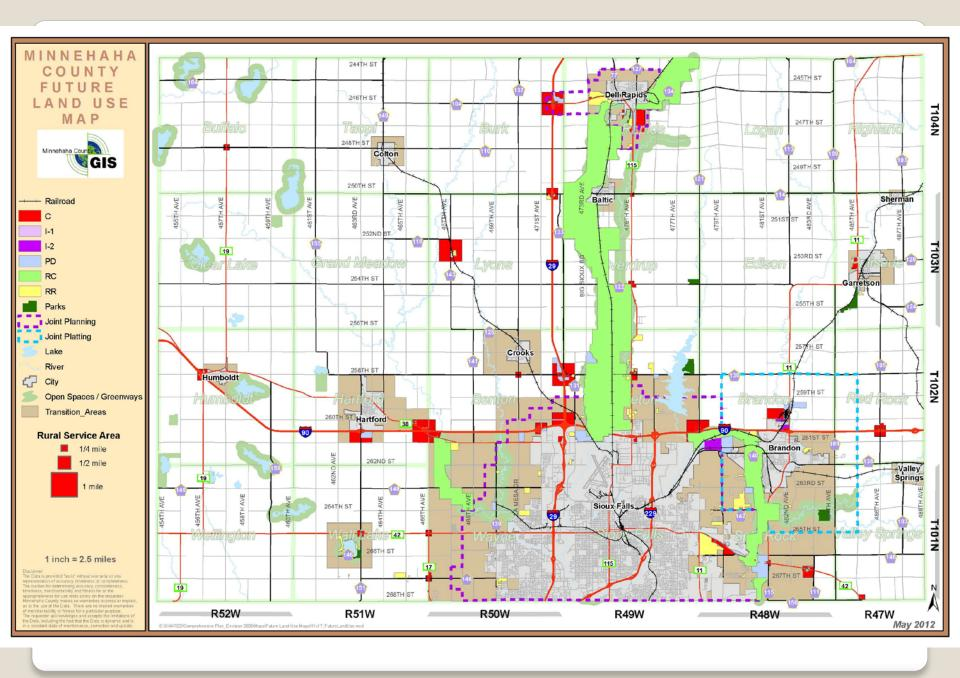
# Other Questions or Comments?

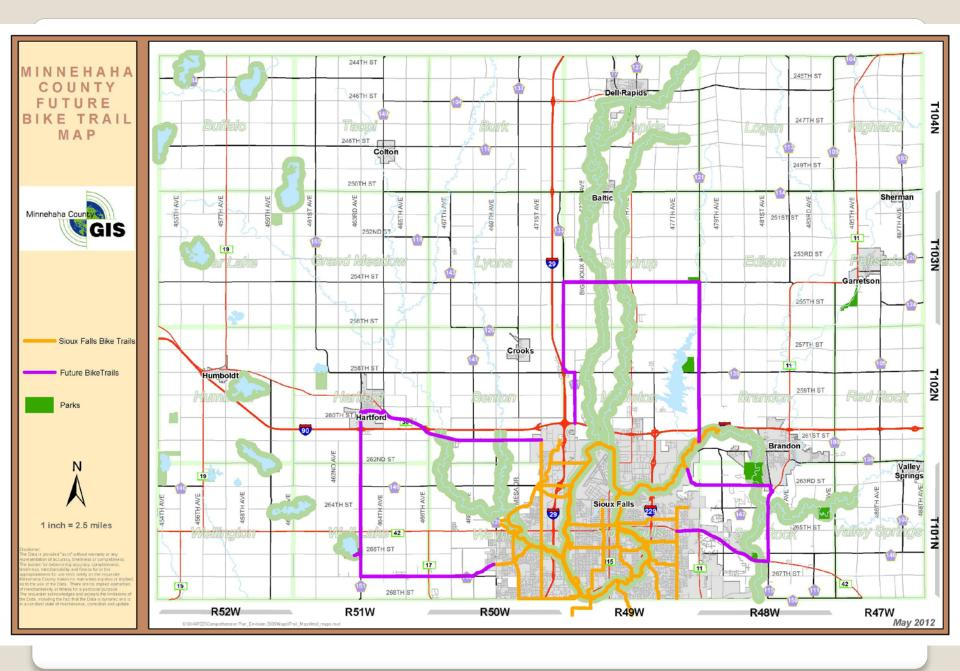
envision2035.minnehahacounty.org

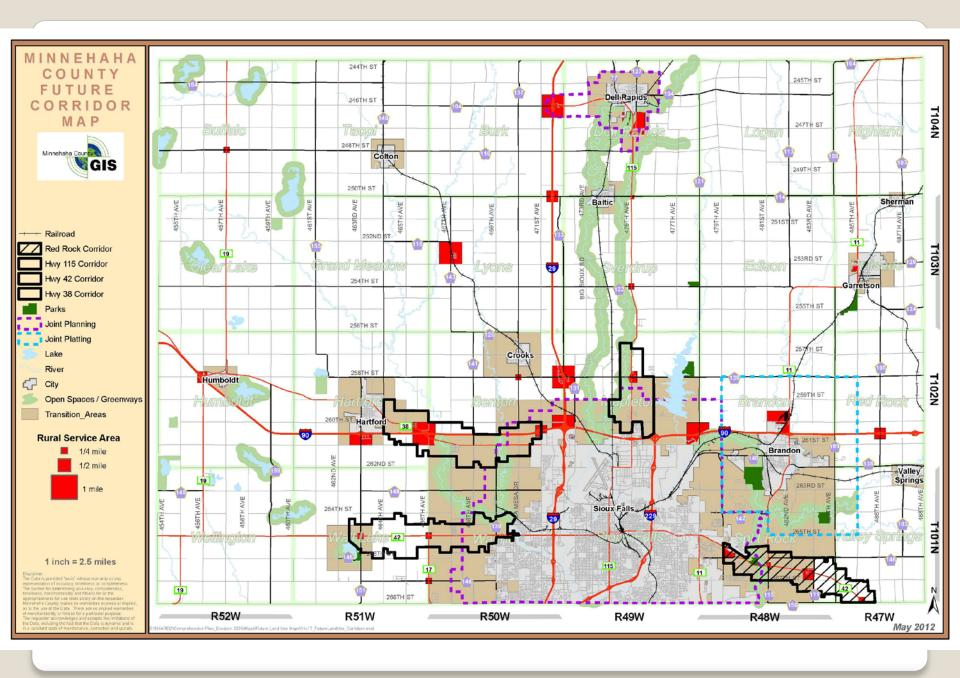
# Next Meeting?

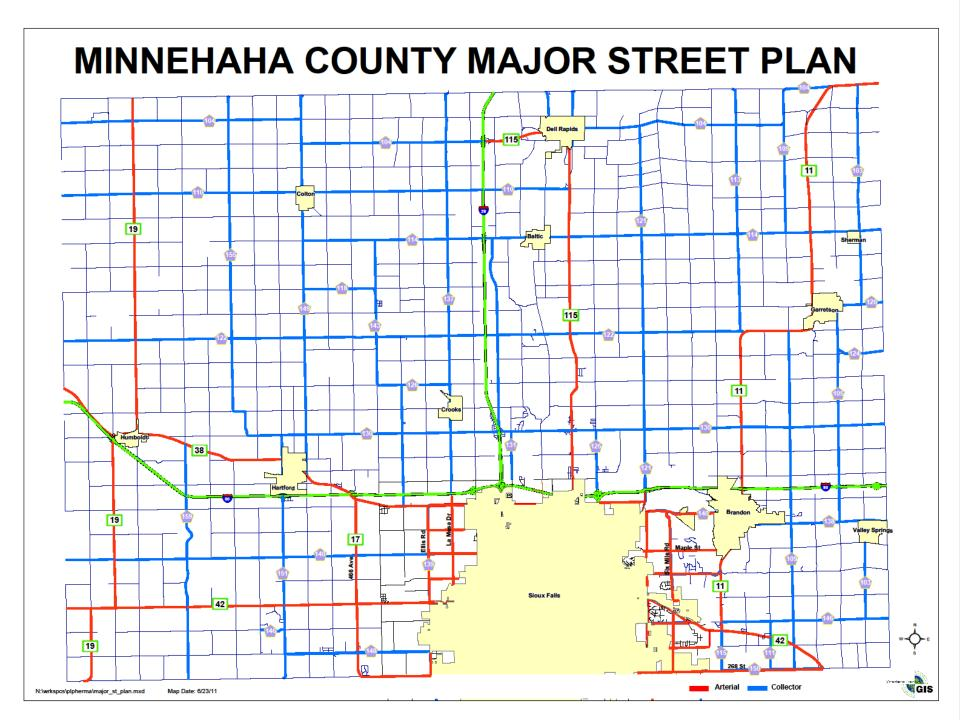
# To Be Announced 2013 Calendar? Thursday @ 3pm?

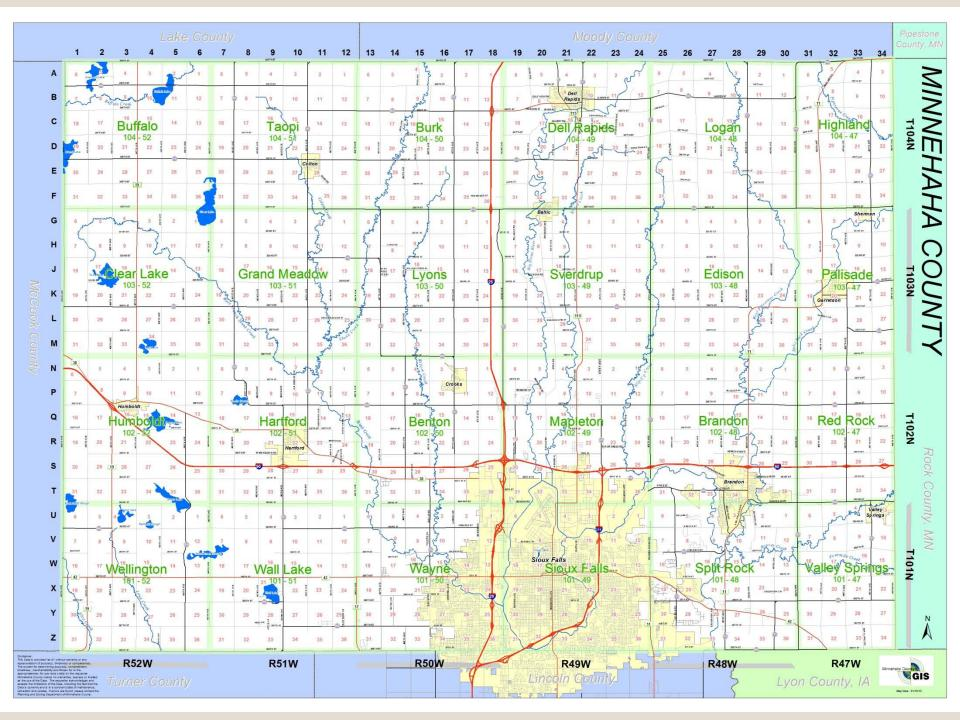


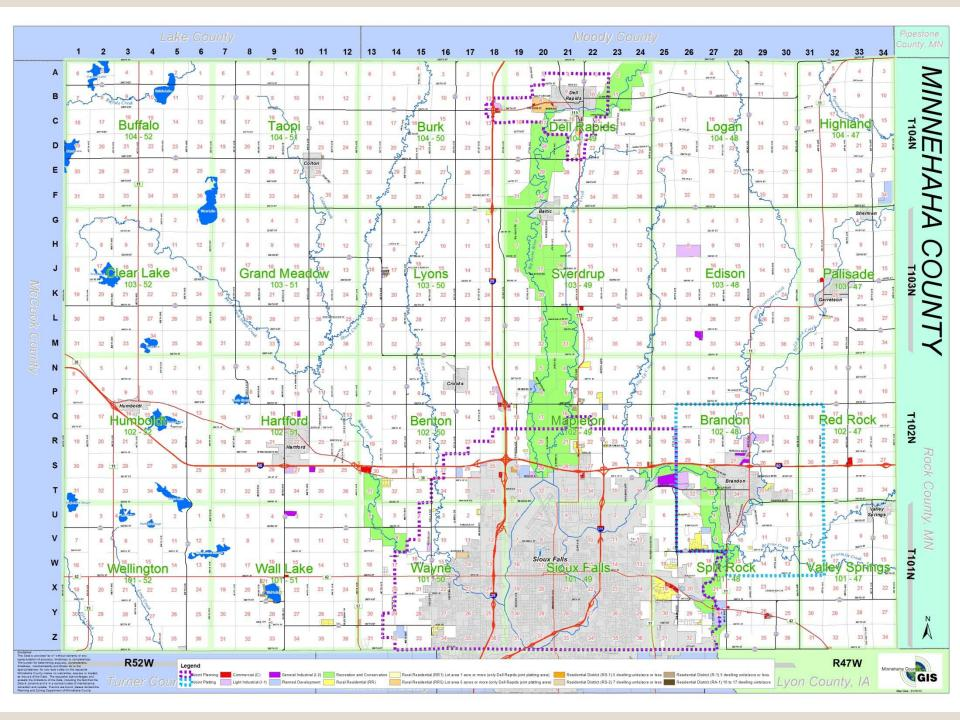












#### **Envision 2035**

#### **Task Force**

- 1. Lee Burggraff
- 2. Mike McAreavey
- 3. Deb Bunde
- 4. Steve Dick
- Bonnie Duffy
- 6. Larry Haug
- 7. Bruce Aljets
- 8. Shannon Nordstrom
- 9. Steve Becker
- 10. Ron Klingenberg
- 11. Jesse Randall
- 12. Fran Phillips
- 13. Kris Swanson
- 14. John Zomer

#### **Advisory Board**

- 1. Dave Loveland
- 2. Slater Barr
- 3. Todd Schuver
- 4. Brooke White
- 5. Andy Gabbert
- 6. Dean Nielsen
- 7. DJ Buthe
- 8. Kevin Crisp



Minnehaha County

Envision 2035 Task Force and Advisory Board Members